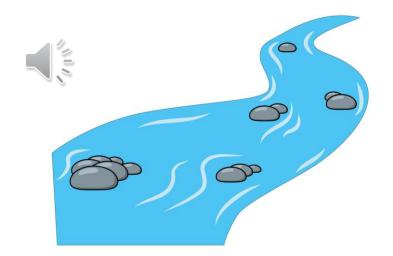
# GEOGRAPHY – RIVERS OF EUROPE

LO: TO LOCATE RIVERS IN EUROPE

(ATLAS, GLOBE, AERIAL IMAGES AND DIGITAL MAPPING TECHNOLOGY – GOOGLE EARTH)





# WHAT DO WE ALREADY KNOW?

What is a river?

Can you name the river in Egypt, Africa?

Can you name the river in London, England?

Can you name any other rivers of the world?





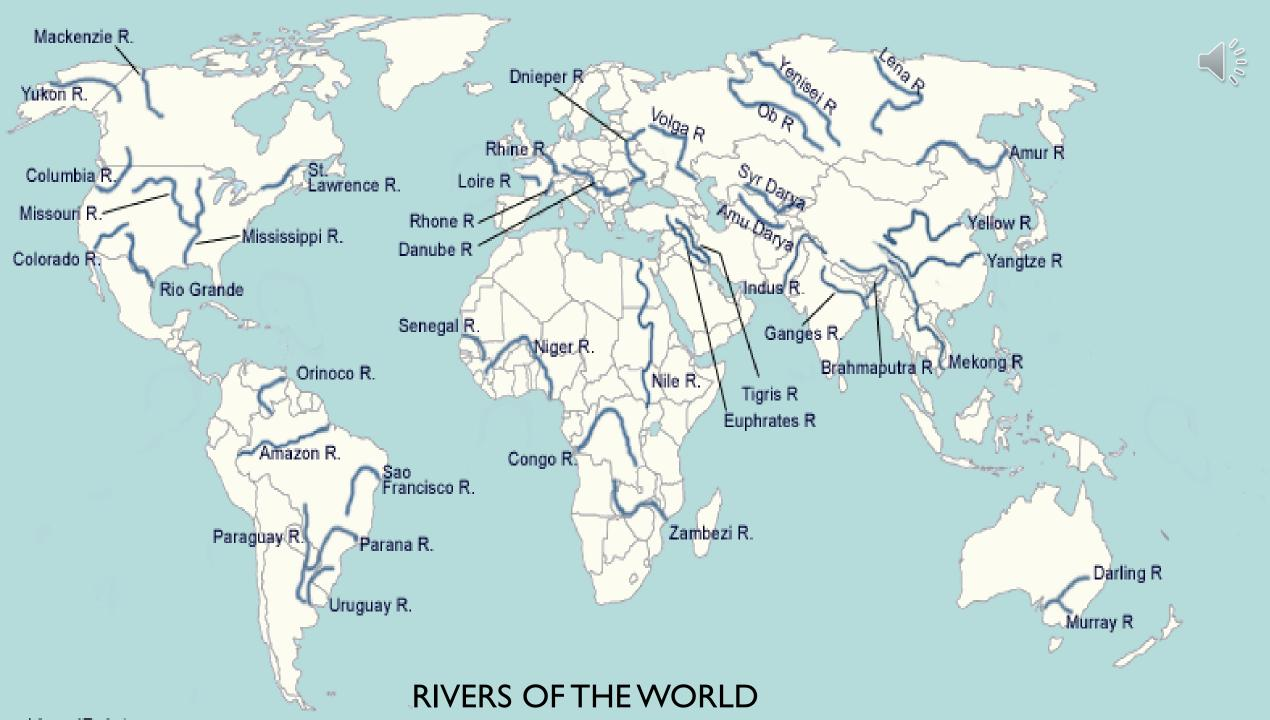
# $\langle$

# WHAT IS A RIVER?

- A path that water takes as it flows downhill towards the sea
- Rivers can be long, short, wide or narrow
- They often join to make more bigger rivers







## THE LONGEST RIVER IN WORLD – RIVER NILE – 6650 KM





#### Research – can you find:

- The Volga River
- The Danube River
- The Douro River

Which countries are they in?

#### Let's explore

https://earth.google.com/web/ @40.52766488,23.82635291, 1405.79411224a,13406739.77 213144d,35y,0h,0t,0r

### LONGEST RIVER IN EUROPE – THE VOLGA RIVER – 3531 KM





 $\langle 0 \rangle$ 

Flows through central Russia into the Caspian Sea

Starts in the hills in Moscow 225m above sea level

# 

### THE DANUBE RIVER – 2850KM



Second longest river

Flows through 10 different countries before heading out to the black sea



Gathers from over 300 tributaries

It starts its journey in Romania

### THE DOURO RIVER – 897 KM



Borders Spain and Portugal

It has carved out lots of steep sided valleys



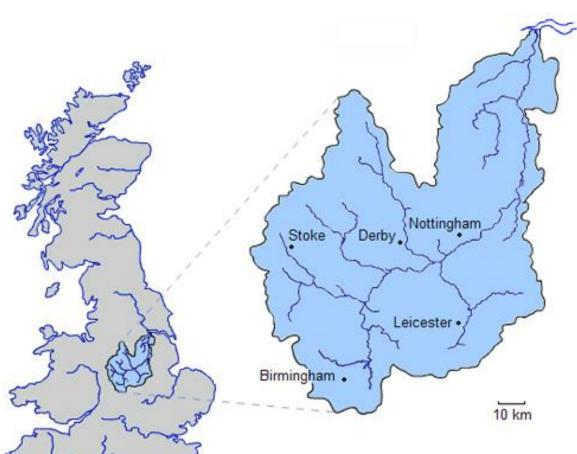
0000

### THE RIVER TRENT – 298KM



The river passes through <u>Stoke-on-</u> <u>Trent, Stone, Rugeley, Burton upon Trent</u> and <u>Nottingham</u> before joining the <u>River</u> <u>Ouse</u> at <u>Trent Falls</u>

It empties into the <u>North</u> <u>Sea</u> between <u>Hull</u> in <u>Yorkshire</u>



# TASK ONE: LABEL THE RIVERS

Your task:	1 River Shannon	386 km	7 River Ure/Ouse	208 km
	2 River Severn	354 km	8 River Barrow	192 km
Using an atlas and online				
maps to help you, identify	3 River Thames	346 km	9 River Tay	188 km
each of these rivers marked	4 River Trent	297 km	10 River Suir	184 km
on the map above. The first	5 River Great Ouse	230 km	11 River Spey	172 km
one is done for you.	6 River Wye	215 km	12 River Clyde	172 km
			13 River Nene	161 km

#### LONGEST RIVERS - BRITISH ISLES



## TASK TWO



